
TRACT I

69 Acres

Ideal for Aviation/Aviation Support Located in Federal Opportunity Zone







County

Majority in Greenville County, small portion within Spartanburg County

City Limits

None

Location

Southeast side of the GSP runway and west side of GSP Drive, tract fronts along the east side of the airport

Zoning

None

Access/Frontage

GSP runway and GSP Drive

Runway Access

Yes

Railway Access

No

Distance to Interstate

I-85: 1.3 miles, **I-26:** 16.5 miles

Topography

Level to steeply sloping, northern end is graded level, southern end is sloping to steeply sloping

Flood Plain

No

Wetlands/Streams

Delineation not completed

Shape

Irregular

GSP Airport Environs Area

Yes

Building Potential

Excellent

Utilities

All available

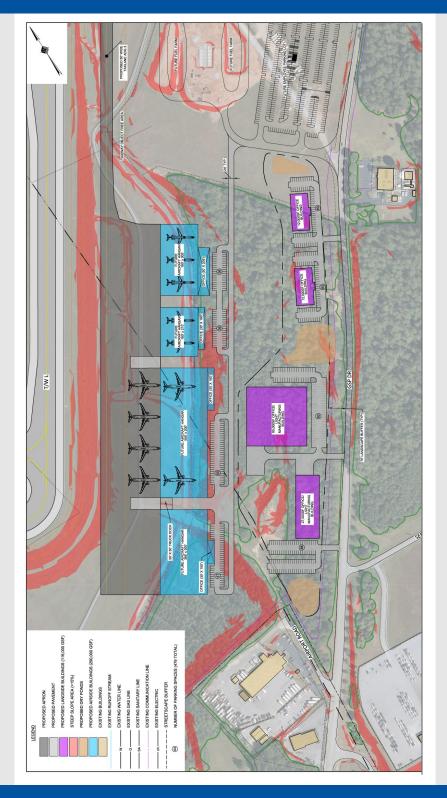
Additional Renderings/Pictures on Page 2



Carlos E. Ruiz, A.A.E. | Director of Commercial Business Greenville-Spartanburg International Airport cruiz@gspairport.com | 864.848.6208

Development Concept







Development Concept

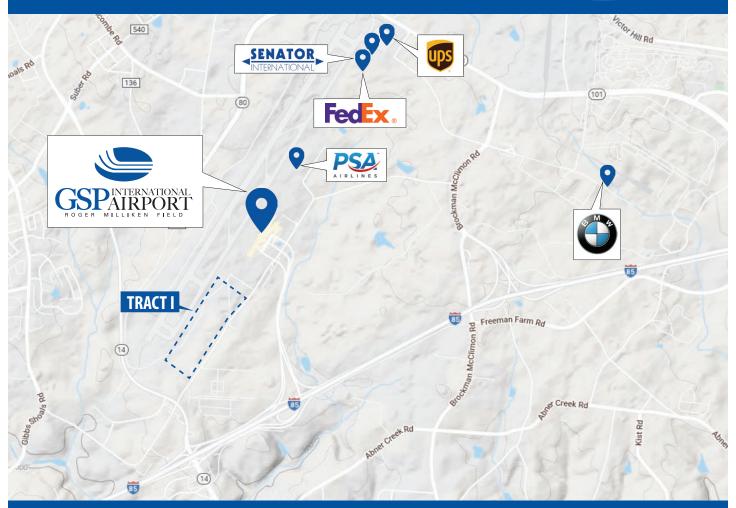


Proposed Permanent MRO Facility



Area Industry Map







Contact:

Carlos E. Ruiz, A.A.E.
Director of Commercial Business
Greenville-Spartanburg International Airport
Email: cruiz@gspairport.com
P: 864.848.6208